Ghaxaq

Planning Control Applications

PC Number: PC 0035/12

Proposal: To establish the zoning, building height and road alignment of

the Rationalisation Site (2006). (Change in height limitation).

Location: Site at Tal-Giarda/Tal-Qattus, Triq Patri Girgor Grima, Triq

Giovanni Scicluna, Ghaxaq.

Architect: Mr. Mario Axisa A&CE

Applicant: Mr. Carmelo Vassallo et al

Date of Endorsement: 5th October 2017

Drawing Numbers: PC 35/12/1AB/74B.

At EC meeting held on 3rd July 2017, EC approved PC 35/12/74B subject to the following conditions;

- 1. The area is zoned as a Residential Area in terms of policy SMHO 02 of the South Malta Local Plan (2006), or any other subsequent amendment.
- 2. The building heights for the area shall not exceed the maximum limits indicated on Map PC 35/12/74B.
- 3. The public open space indicated as B3 on Map PC 35/12/74B shall only be used for landscaping purposes.
- 4. The design and implementation of the public open space indicated as B3 on Map PC 35/12/74B shall be included as part of the first development application submitted on the comprehensive sites; B1 and/or B2.
- 5. The public open space B3 should include 50% soft landscaping.
- 6. Particular attention must be given to the design of buildings abutting onto the designated public open spaces so as to ensure that no adverse visual impacts are created especially through the creation of blank party walls. No direct access shall be permitted on designated public open spaces.
- 7. Boundary walls along the road at edge of scheme should be constructed in traditional random rubble (sejjiegħ), avoiding ashlar walls and walls faced/clad in rubble.
- 8. A method statement describing the method of construction of the embankment wall, including measures to offset further overspill, and providing a representative sections through the site and surrounding indicating the method of construction of the boundary wall shall be included as part of first planning application development submitted within the PC site boundary.

Conditions for PC 0009/08

- 9. All new development within the rationalisation site are to include a reservoir with a capacity of 20% in excess of the minimum requirement of Part II of L.N. 227 of 2016 Development Planning (Health and Sanitary) Regulations, 2016.
- 10. Details of the construction of the street are to be submitted within six months of the date of issue of approval of this application.
- 11. Site shall not be subject to Floor Area Ratio Planning considerations.
- 12. Detailed development proposals shall be subject to any legal third party access rights through or to the site.
- 13. PC Zoning Application Fees are to be settled by applicants as per LN356/10 as amended by LN163/16 at the Development Planning Application (DPA) stage.

500m

004494



Min Easting = 56459.72, Min Northing = 66843.85, Max Easting = 56859.72, Max Northing = 67344.34

0-

400m

MEPA

0m

St. Francis Ravelin Floriana PO Box 200, Valletta. Malta Tel: +356 240976 Fax: +356 224846 www.mepa.org.mt

Site Plan, Scale 1:2500 Printed on: Tuesday, November 29, 2011 Not to be used for interpretation or scaling of scheme alignments

Copyright @ Malta. Not for resale.

MARIO AXISA
B.E. & A. (Hons), A. & C.E.
ARCHITECT & CIVIL ENGINEER

55, Triq Patri Indri Vella,
Pembroke PBK 1370, Malta.



PC Number: PC 0001/14

Proposal: To amend condition regulating height limitation of site, established in PC

0071/07, by eliminating the following conditions:

a) No penthouses are allowed on the site,

b) No washrooms are allowed.

Location: Site at Triq Hal Millieri, Triq in-Nigem, Triq il-Habb il-Qamħ and Triq il-Lellux,

Ghaxaq

Architect: MEPA

Applicant: MEPA

Date of Endorsement: 13th August, 2014.

Conditions:

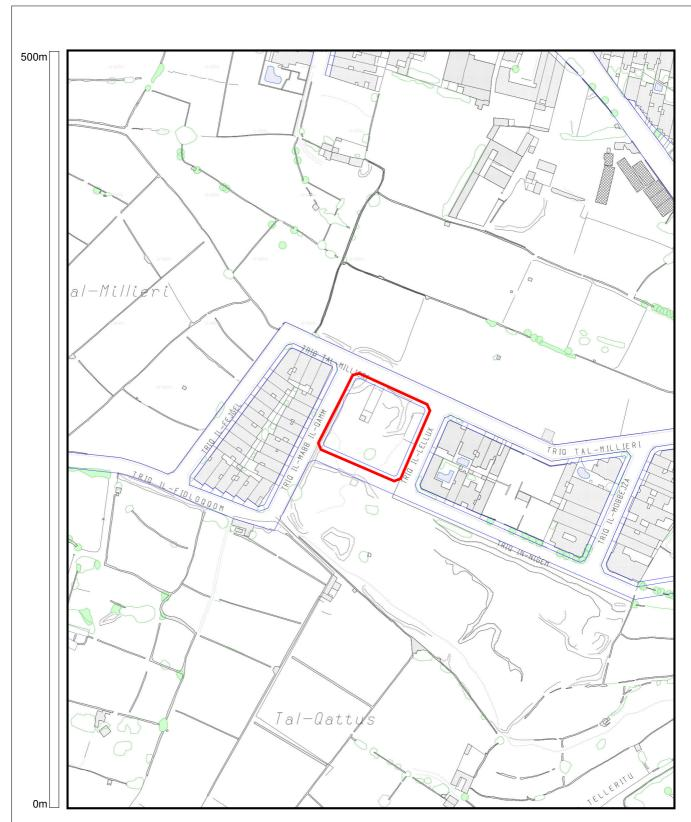
The condition regulating building height limitation of site, established by PC 0071/07 is being amended, by eliminating the following conditions:

• No penthouses are allowed on the site, and

• No washrooms are allowed.

Consequently, the amended condition defining the maximum height limitation on site shall read:

Building Height: 3 Floors with Basement. No Semi-Basement allowed, as per Map PC01/14/12.



Min Easting 55723.06, Min Northing 67058.04, Max Easting 56123.06, Max Northing 67558.04

Om 400m

MEPA - www.mepa.org.mt

St. Francis Ravelin Floriana FRN 1230, Malta

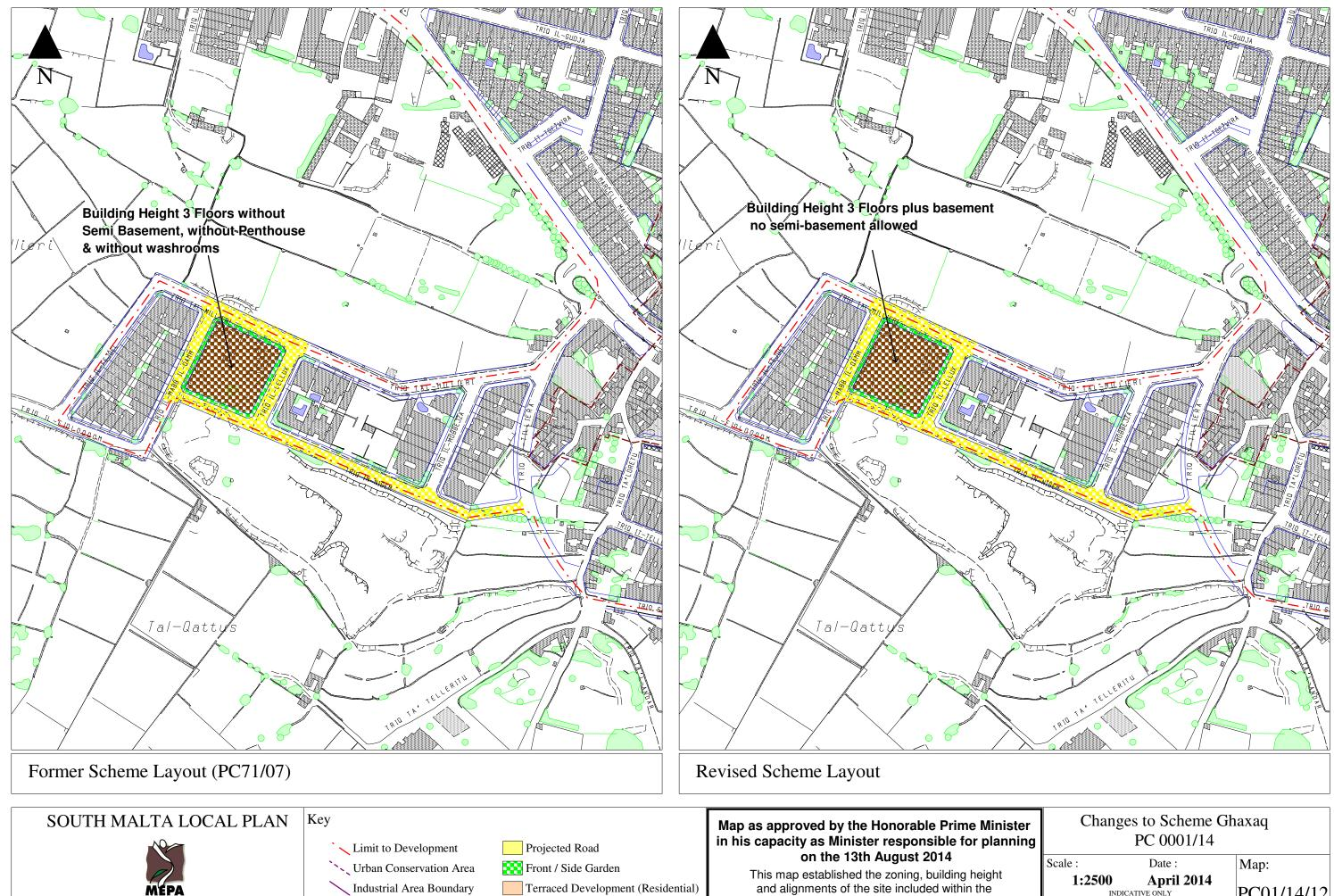
PO Box 200, Marsa MRS 1000, Malta Tel: +356 2290 0000 Fax: +356 2290 2295

Site Plan, Scale 1:2500

Printed on: Friday, January 17, 2014

Not to be used for interpretation or scaling of scheme alignments Copyright © MEPA - Malta Environment & Planning Authority. Not for resale. Strictly for Internal Use Only.





L-Awtorita` ta' Malta Dwar l-Ambjent u l-Ippjanar Malta Environment & Planning Authority

Industrial Area Boundary

(Building Height 3 Floors + basement Alignment no semi-basement allowed) Location of Amendment

development boundaries in accordance with the Partial Structure Plan Review published in the Government Gazette on the 27 th February 2007. INDICATIVE ONLY

Not to be used for measurement or direct interpretation.

Maps to be used in conjunction with Policy Document.

PC01/14/12

Base Maps - 1988 Survey Sheets Copyright Mapping Unit, Malta Environment & Planning Authority **PC Number:** PC 0086/07

Proposal: To establish building height at 2 floors plus 3 courses basement for sites B

and E, road alignment for site A and Site E in line with former scheme layout. Establish zoning conditions for site E as Terraced Development (Residential

Area).

Location: Site at Triq Tal-Barrani, Triq iz-Zejtun, Wesgha ta' Bir id-Deheb and Triq il-

Gistakor, Għaxaq.

Architect: MEPA

Applicant: MEPA

Date of Endorsement: 19th October, 2011.

Conditions:

1. Site is zoned for terraced residential development subject to SMLP Policy SMHO 02

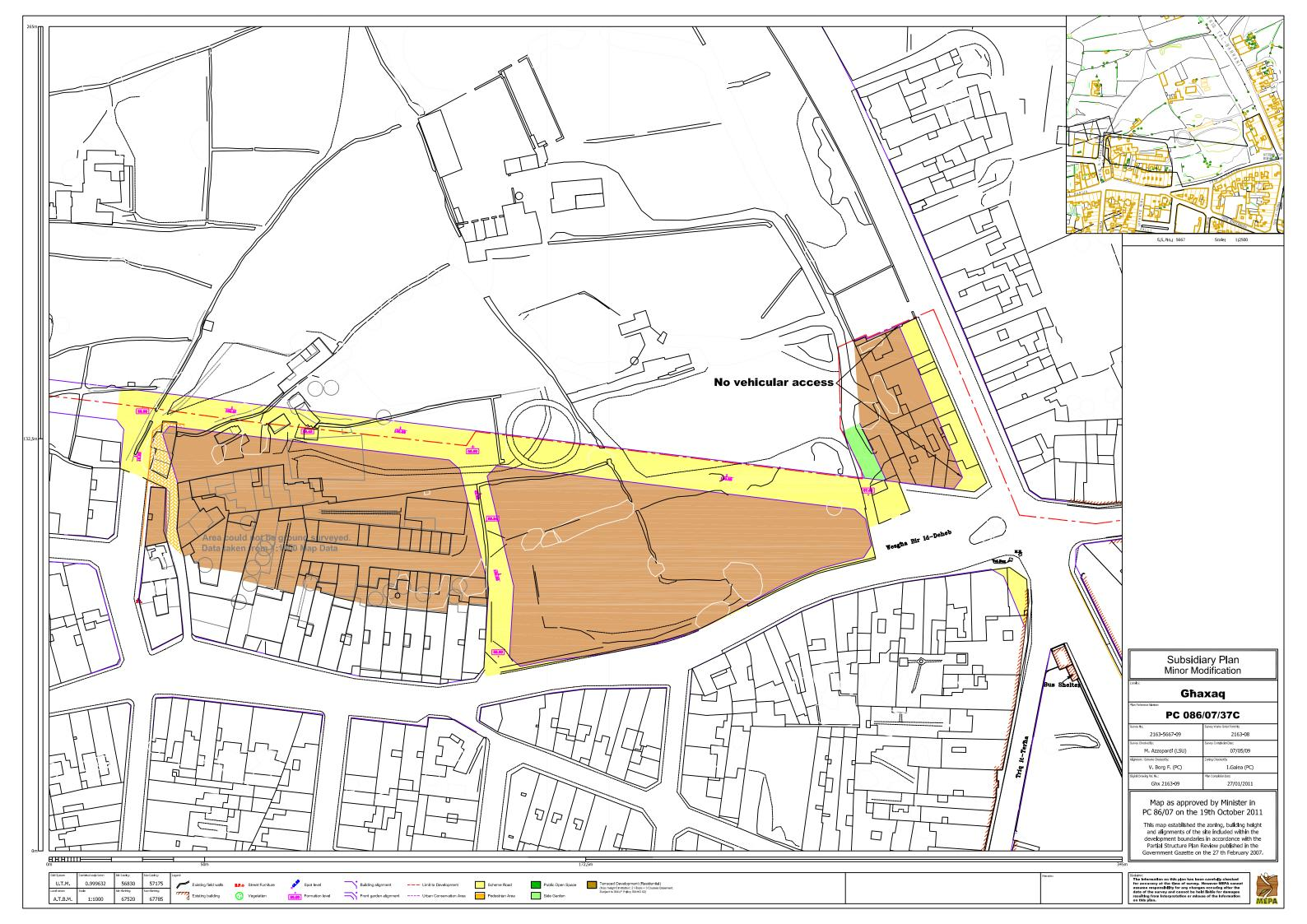
2. Maximum height limitation is 2 floors + 3 courses basement.

3. No semi-basements are allowed on this site.

4. No vehicular access is allowed onto Triq tal-Barrani.

5. Site shall not be subject to Floor Area Ratio (FAR) planning considerations.

6. Detailed development proposals shall be subject to legal third party rights, including those related to access through or to the site.



PC Number: PC 0071/07

Proposal: To establish building height at 3 floors.

Location: Site at Triq Hal-Millieri, Triq in-Nigem, Triq il-Habb il-Qamh and Triq il-Lellux;

Ghaxaq

Architect: MEPA

Applicant: MEPA

Date of Endorsement: 16th March, 2009.

Conditions:

The proposal on drawing PC 0071/07/10A was **Approved** with the following conditions:

• No Semi Basements are allowed

- No Penthouses are allowed on the site
- No Washrooms are allowed

